

mtsberg@hrca.on.ca e-mail: 8524-458 (506) Telephone: 9755-428 (209) Campbellville, Ontario LOP 180 2259 Milburough Line Mountsberg Wildlife Centre

> admin@hrca.on.ca :lism-9 www.conservationhalton.on.ca internet:

PIOY-922 (209) :XE1 Telephone: 85TT-955 (206)

RRZ Milton, Ontario L9T 2X6 2596 Britannia Road West Conservation Halton

and educational experiences are being protected and are available for recreational of more than 9000 acres of conservation lands that tershed. The Mountsberg Conservation Area is part throughout its area of jurisdiction known as the wacontributes to the quality of life in communities mental agency that protects local ecosystems and Conservation Halton is a community based environ-

Conservation Halton

Welcome · · to Mountsberg

The Mountsberg Conservation Area is a natural environment park that is protected and managed by Conservation Halton. The 472 hectare park includes extensive wetlands, forests, fields and a 202 hectare water control reservoir that was built in 1966. The conservation area is a unique blend of wildlife sanctuary and environmental education centre. The park includes 16 km of nature trails, a demonstration sugar bush, visitors centre, a wildlife walkway with elk, bison and birds of prey and a children's PlayBarn.

The Mountsberg Reservoir and Bronte Creek

The Mountsberg Reservoir was created by building a dam on Bronte Creek as it flows through the park on its way to Lake Ontario. The wetlands in the park and to the north of the reservoir are considered provincially significant. These wetland complexes include various habitats for uncommon birds. amphibians and reptiles. Wetlands are critical to creek systems by retaining flood waters, filtering sediment and pollutants to improve water quality, and providing rich and diverse habitats for many species of flora and fauna. This reservoir offers fishing, canoeing, kayaking and waterfowl viewing opportunities.

Wildlife at Mountsberg

The Mountsberg Conservation Area is a great place to watch birds and view wildlife year round. With extensive wetlands, forests and meadows, the park has various natural habitats that support a wide diversity of plants and animals. The park also includes several creeks, ponds and a large reservoir that attracts

hundreds of birds, particularly waterfowl and shore birds during spring and fall migration. The visitors centre has displays and educational programs on the park's natural and cultural resources.

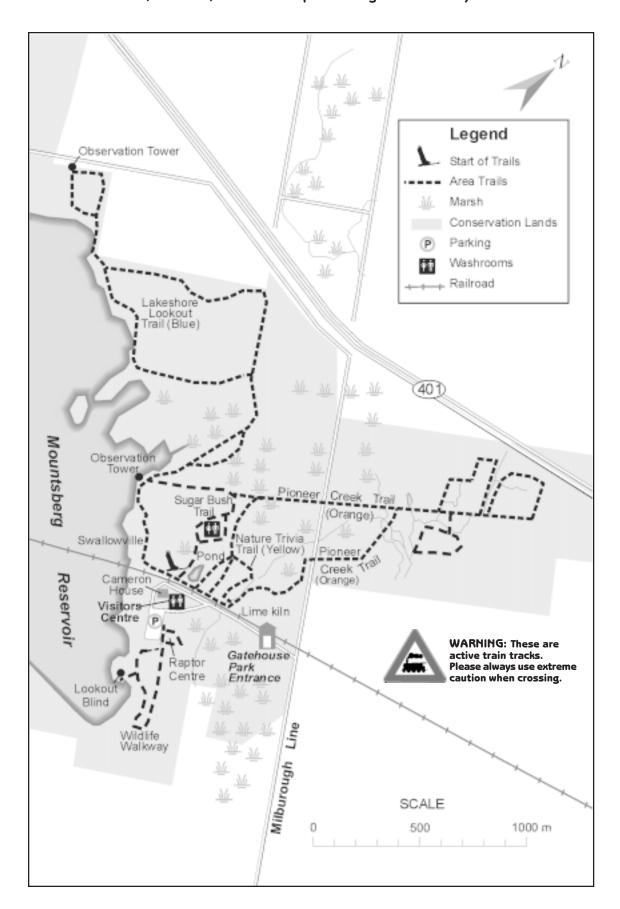
Support Conservation!



All gift shop proceeds stay at Mountsberg to support the programs and facilities

Mountsberg Trails

Mountsberg has 16 km of colour coded trails for hiking, biking and cross-country skiing. The trails follow old farm roads, lakeshore, and woodland paths through a wide variety of natural habitats.



Trail distances are measured from the start of trails

Wildlife Walkway 1.6 km (30 minutes)







This hard packed trail begins at the Raptor

Centre where birds of prey are featured. The trail passes several specially designed enclosures with hawks, falcons, eagles and owls that are non-releasable due to permanent injuries. The trail also includes enclosures with bison and elk. Near the end of the trail a boardwalk leads to a Lookout Blind that overlooks the reservoir

Pioneer Creek Trail 6.5 km (2 hours)





This natural earthen trail is well sheltered, wooded and gently rolling. The trail passes pioneer fences, lime kilns and several small creeks and swampy areas. Trail users should be careful at 2 points where the trail crosses the Milburough Line. The looped trail returns to the starting point by way of the Mountsberg sugar bush.

Sugar Bush Trail 1.5 km (20 minutes)



This looped trail follows old farm roads and passes through a working sugar bush that is operated during March and April. The trail returns to the starting point at the edge of a wooded area near the Mountsberg Reservoir.

Nature Trivia Trail 1.5 km (15 minutes) 🔨



3 The Nature Trivia Trail is a small loop off the Pioneer Creek Trail. This earthen trail includes a inumber of stops that test your knowledge about nature. Pick up visitors centre. nature. Pick up a Nature Trivia Quiz sheet at the

Lakeshore Lookout Trail 5.6 km (2 hours)



■ The Lakeshore Lookout Trail follows the shoreline of the Mountsberg Reservoir. This scenic earthen trail features two, 10 metre high observation towers where hundreds of birds can be seen. especially during migration. The trail includes three smaller loops that pass through woodlands, plantations and marsh areas

Please help protect this sensitive area by following our trail regulations.

Trail Regulations

- Dogs must be kept on leash and are not allowed on the Wildlife Walkway.
- Do not litter trails or remove any natural materials.
- Stay on the marked trails.
- Horseback riding requires a special permit. Caution must be taken when crossing the marked rail crossing.
- Take only photos and walk softly on the earth.

Thank you.



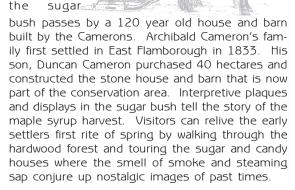
The Douglas G. **Cockburn Raptor** Centre

Sine 1994 The Douglas G. Cockburn Raptor Centre has provided educational and entertaining displays and presentations regarding local birds of prey. The Centre includes an exhibit gallery, video theatre, flyway, and our resident population of owls, hawks, eagles, falcons, and

Mountsberg's Mapletowne



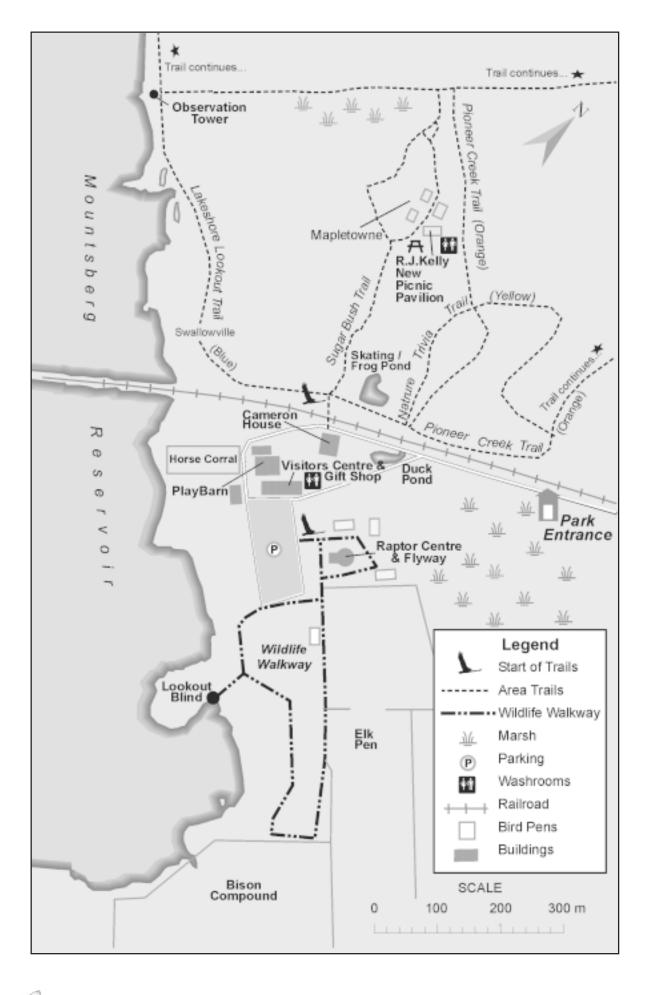
During March and April, visitors can enjoy the first taste of spring at the Mountsberg Sugar Bush The trail to

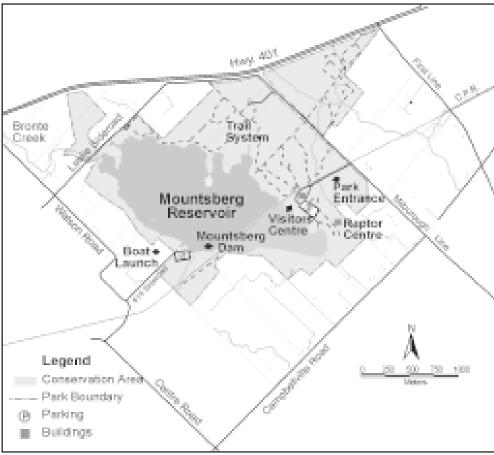


Visitors Centre

The visitors centre includes displays, washrooms, gift shop, lunch room and a theatre where educational programs are available year round.







Bird's Eye View of the Mountsberg Conservation Area

The Mountsberg Conservation Area is one of the largest parks operated by Conservation Halton. The area includes provincially significant wetlands and a large water control reservoir located at the headwaters of Bronte Creek, an important natural waterway in the watershed. The conservation area is a significant wildlife refuge and environmental education centre

Visit Mountsberg every season... and experience the area's unique natural heritage programs.

Winter Days in the Country (January and February) Cross-country skiing, snowshoeing, skating on the farm pond, bird of prey presentations.

Maple Syrup Days Maple syrup demonstration with pancake pavilion and sugar bush, horse-drawn wagon rides, and bird of prey presentations.

Spring Fever Days (April, May and June) Wildflower viewing and bird watching, bird of prey presentations, hiking and biking.

Summer Davs (July and August) Picnicking, birdwatching, fishing, bird of prey presentations, leisurely walks and biking

Changing Seasons (September, October, November) View the fall colours, wagon rides, bird of prey presentations, great hiking, biking and fishing.

Education Programs

Reservations are required for school and group education programs.

The Ways of the Woods Summer Day camp is offered during July and August for children 6 - 14 years old with busing provided and many other sites visited. Youth Group Programs for scouts, cubs, beavers, quides and brownies are also available year round.

(Year Round) Weekends and holidays throughout the year Weekdays with limited facilities and services. Please inquire with area staff about seasonal facilities and services availability.

Hours of operation: 10 am – 4 pm unless otherwise

Visit these other Conservation Halton parks for more great natural experiences

Kelso (905) 878-5011

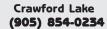
Swimming, boating, biking, downhill skiing, snowboarding, group camping, fishing, museum

> **Mount Nemo** (905) 336-1158

Hiking, scenic viewing, Bruce Trail, Interpretive lookout

Rattlesnake Point (905) 878-1147

Scenic cliff lookouts, hiking, rock climbing, group camping



Reconstructed Iroquoian village, visitors centre, rare lake with boardwalk, hiking trails and Niagara Escarpment Lookout

> **Hilton Falls** (905) 854-0262

Hiking, biking, cross country skiing, Bruce Trail, waterfall, mill ruins



